### CITY OF BIRCHWOOD VILLAGE 207 BIRCHWOOD AVENUE BIRCHWOOD, MINNESOTA

### MINUTES OF THE SPECIAL CITY COUNCIL MEETING April 23, 2024, 6:45 P.M.

### **MEMBERS**:

Margaret Ford	Mayor
Mark Foster	Councilmember
Ryan Hankins	Councilmember
Justin McCarthy	Councilmember
Katherine Weier	Councilmember

### STAFF:

Rebecca Kellen

City Administrator

Minutes prepared by Rebecca Kellen from a video recording.

### 1. CALL TO ORDER

A. Mayor Ford called the meeting to order at 6:45PM.

### 2. APPROVE AGENDA

On a motion made by Councilmember McCarthy, seconded by Councilmember Weier, it was resolved to approve the agenda. All in favor; motion carried.

### 3. CONSENT AGENDA (0:1:05)

On a motion made by Mayor Ford, seconded by Councilmember McCarthy, it was resolved to approve the consent agenda, Resolution 2024-23, Approving an IT Managed Services Agreement with Techie Dudes. All in favor. Motion carried.

### 4. CITY BUSINESS (0:1:53)

- A. Road Work Maintenance City Engineer Marcus Johnson
  - **a.** Mayor Ford thanked Marcus for his work in providing a plan that tackles the roughest areas first and optimized economies of scale.
  - **b.** City Engineer Marcus Johnson reviewed the preliminary cost estimate that differs from the previous estimate in extending the area to be reclaimed further down on Oakridge Drive and adding the water main break patching. See attached.

- ORPORY, ORPORY, SEAL
- c. City Engineer Marcus Johnson said that the cost estimate is \$106,961.33.
- **d.** City Engineer Marcus Johnson said that the next step is for him to reach out to local contractors to get estimates and that hopefully the bids will be back prior to the next city council meeting for review.
  - e. Councilmember McCarthy said that the plan is to do a reclaim and reshape to Oakridge Drive and Five Oaks Lane and mill and overlay on Oakhill Court and that the quote includes pothole patching.
  - f. City Engineer Marcus Johnson said that his quote is conservative.
  - **g.** City Engineer Marcus Johnson said that he doubled the pothole patching amount from the previous quote received from Nugent.
  - **h.** Councilmember Hankins expressed gratitude to Marcus Johnson and Mayor Ford for their work on this.

On a motion made by Councilmember McCarthy, seconded by Councilmember Foster, it was resolved to approve City Engineer Marcus Johnson to get bids on the plan that was reviewed at the meeting. All in favor. Motion carried.

#### 5. MEETING CLOSE (0:10:30)

On a motion duly made by Councilmember Hankins, seconded by Councilmember McCarthy, it was agreed that there was no further business for the Council to transact in an open session; the meeting was closed to the public at 6:55 p.m.

#### DISCLAIMER

The above minutes should be used as a summary of the motions passed and issues discussed at the meeting. This document shall not be considered a verbatim copy of every word spoken at the meeting.

Mayor Margaret Ford

City Administrator Becky Kellen

### PRELIMINARY COST ESTIMATE

### 2024 Pavement Maintenance Project

Birchwood Village, Minnesota

Option 3: Reclaim Five Oaks Lane/Oakridge Drive Overlay Oakhill Court

ITEM					
NO.	ITEM	QTY	UNIT	UNIT PRICE	TOTAL
	2024 Pavement Maintenance Project				
1	Mobilization	1	LS	\$5,000.00	\$5,000.00
2	Traffic Control	1	LS	\$2,000.00	\$2,000.00
3	Edge Mill Bituminous	80	LF	\$10.00	\$800.00
4	Bituminous Removal and Patch	180	SY	\$50.00	\$9,000.00
5	Reclaim Existing Bituminous	2267	SY	\$10.00	\$22,666.67
6	Finished Grading	2267	SY	\$2.00	\$4,533.33
7	Type SP 12.5 Wearing Course Mixture (2,B) - Lower Lift	440	TON	\$80.00	\$35,200.00
8	Type SP 9.5 Wearing Course Mixture (1.5,B) - Upper Lift	200	TON	\$80.00	\$16,000.00
9	Pothole Patching	20	TON	\$250.00	\$5,000.00
10	Bituminous Tack Coat	292	GAL	\$5.00	\$1,461.33
11	Sawing Pavement	30	LF	\$10.00	\$300.00
12	Adjust Gate Valve	4	EA	\$500.00	\$2,000.00
13	Adjust Manhole Casting	6	EA	\$500.00	\$3,000.00

Total Estimated Construction Cost 10% Continegencies Total Estimated Project Costs

#### <mark>\$106,961.33</mark>

4/15/2024

DATE:

\$10,696.13 **\$117,657.47** 

# **2024 PAVEMENT MAINTENANCE PROJECT**

### BIRCHWOOD VILLAGE, MINNESOTA







## LEGEND



### RECLAIM, RESHAPE, REPAVE AREA

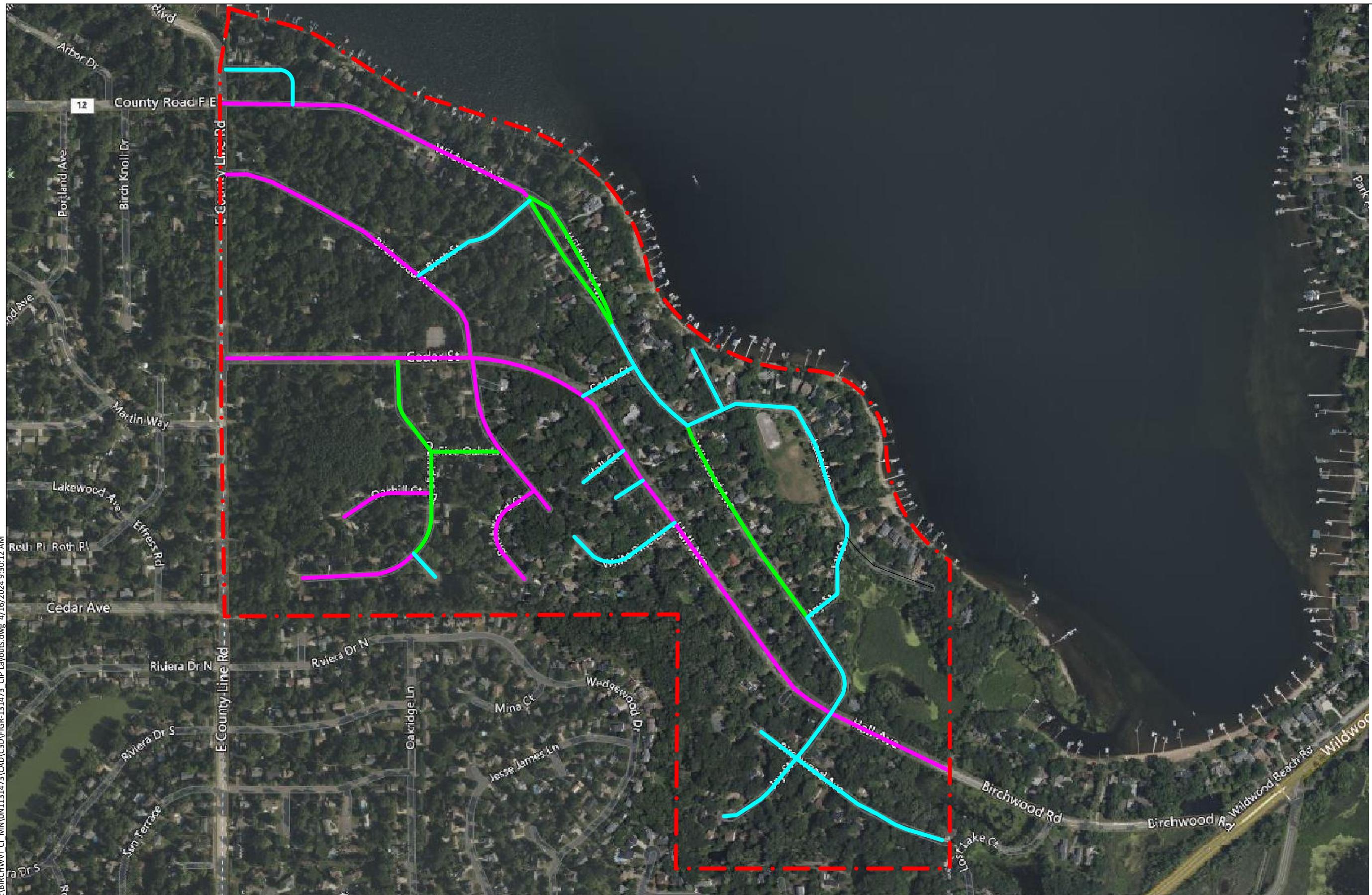
### MILL AND OVERLAY AREA





## **Capital Improvement Plan**

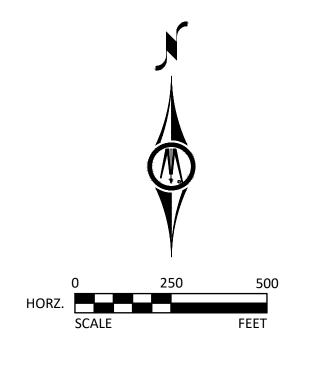
Birchwood Village, MN











## LEGEND

MILL AND OVERLAY

RECLAIM, RESHAPE, REPAVE

CRACK FILL AND SEAL COAT

CITY LIMITS

## **Capital Improvement Plan**

Birchwood Village, MN



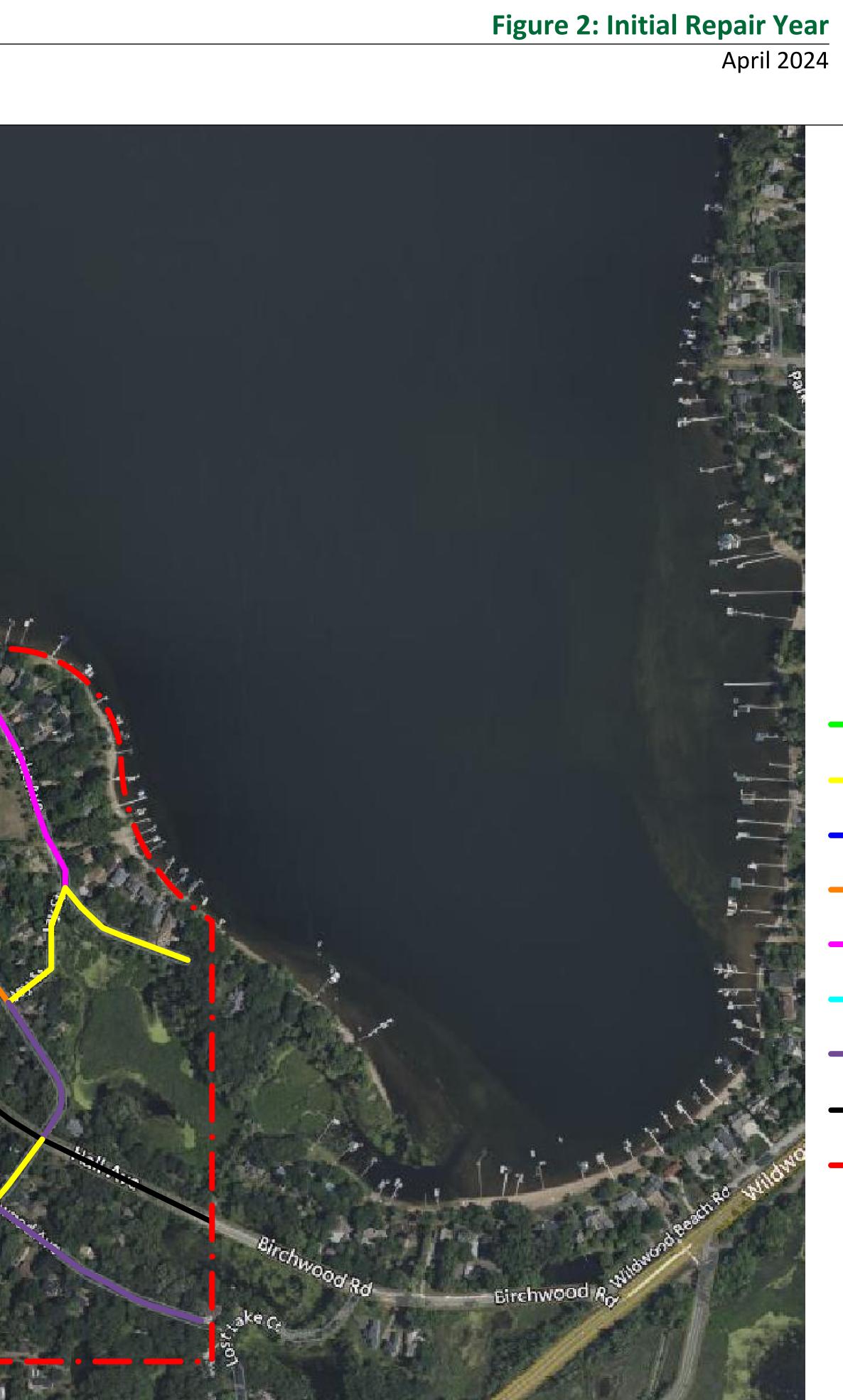




Image: height blackImage: height black <tr< th=""></tr<>
LEGEND
2024
2025
2026
2027
2028
2030
BEYOND 2031
2033-2034
CITY LIMITS

**Repair Method** 

Group 1	
Group 2	
Group 3	
Group 4	

Reclaim, Reshape, Repave Mill + Overlay Crack Fill and Seal Coat

## **Option 1**

STREET SEGMENT FROM		то		Reconstruction Year											
STREET SEGMENT	FROM	10	2024	2025	2026	2027	2028	2029	2030	2031	2032	2033	2034	2035	2036
Birch St.	Birchwood Ave.	End of St.		CFSC										CFSC	
Birchwood Ave.	East County Line Rd.	Cedar St./Hall Ave.					M+O			CFSC					
Birchwood Ave.	Cedar St./Hall Ave.	150' past Birchwood Ct.					M+O			CFSC					
Birchwood Ave.	End of St.	City Limits/End of St.								CFSC					
Birchwood Ct.	Birchwood Ave.	Center of cul-de-sac					M+0			CFSC					
Birchwood Lane	East County Line Rd.	Wildwood Ave.												CFSC	
Cedar St./Hall Ave.	East County Line Rd.	City Limits										M+O	M+0		CFSC
Cedar St.	Hall Ave.	Wildwood Ave.		CFSC											CFSC
Five Oaks Lane	Oakridge Dr.	Birchwood Lane	RRR							CFSC					
Hall Ct.	Hall Ave.	Center of cul-de-sac		CFSC										CFSC	
Iris St.	Wildwood Ave.	Lake Ave.		CFSC										CFSC	
Jay St.	Hall Ave.	Center of cul-de-sac		CFSC										CFSC	
Lake Ave.	Wildwood Ave.	Iris St.					CFSC							CFSC	
Lake Ave.	Iris St.	End of St.		CFSC										CFSC	
Lakewood Lane	Lake Ave.	End of St.		CFSC										CFSC	
Oakridge Dr.	Cedar St./Hall Ave.	Oakview Ct.	RRR							CFSC					
Oakridge Dr.	Oakview Ct.	Center of cul-de-sac							M+0	CFSC					
Oakview Court	Oakridge Dr.	Center of cul-de-sac	CFSC											CFSC	
Oakhill Court	Oakridge Dr.	Center of cul-de-sac	M+O							CFSC					
Owi St.	Wildwood Ave.	End of St.		CFSC										CFSC	
Rice/Rosa Lane	Birchwood Ave.	End of St.		CFSC										CFSC	
White Pine Lane	Hall Ave.	Center of cul-de-sac		CFSC										CFSC	1
Wildwood Ave.	East County Line Rd.	Owl St.							M+0		CFSC				
Wildwood Ave. (One Way South)	Owl St.	625' South of Owl St.			RRR						CFSC				
Wildwood Ave. (One Way North)	Owl St.	625' South of Owl St.			RRR						CFSC				
Wildwood Ave	Lake Ave.	Iris St.				RRR					CFSC				
Wildwood Ave.	625' South of Owl StLake Ave.	Iris StHall Ave.									CFSC				
Estim	ated Yearly Construction Cost		\$ 120,605	\$ 67,614	\$ 152,778	\$ 168,667	\$ 122,084	\$-	\$ 94,173	\$ 100,466	\$ 83,213	\$ 99,820	\$ 99,820	\$ 92,760	\$ 91,400
	Annual Revenue		\$100,000	\$100,000	\$100,000	\$100,000	\$100,000	\$100,000	\$100,000	\$150,000	\$150,000	\$150,000	\$150,000	\$150,000	\$150,00
	Cash Flow		-\$20,605	\$11,781	-\$40,997	-\$109,664	-\$131,748	-\$31,748	-\$25,921	\$23,614	\$90,401	\$140,581	\$190,761	\$248,001	\$306,60

NOTE: Annual Revenue is anticipated to remain at \$100,000 until 2031 when it will increase to \$150,000. The Crack Fill and Seal Coat repair cycle will begin in 2031.

**Repair Method** 

Group 1	
Group 2	
Group 3	
Group 4	

Reclaim, Reshape, Repave Mill + Overlay **Crack Fill and Seal Coat** 

## **Option 1**

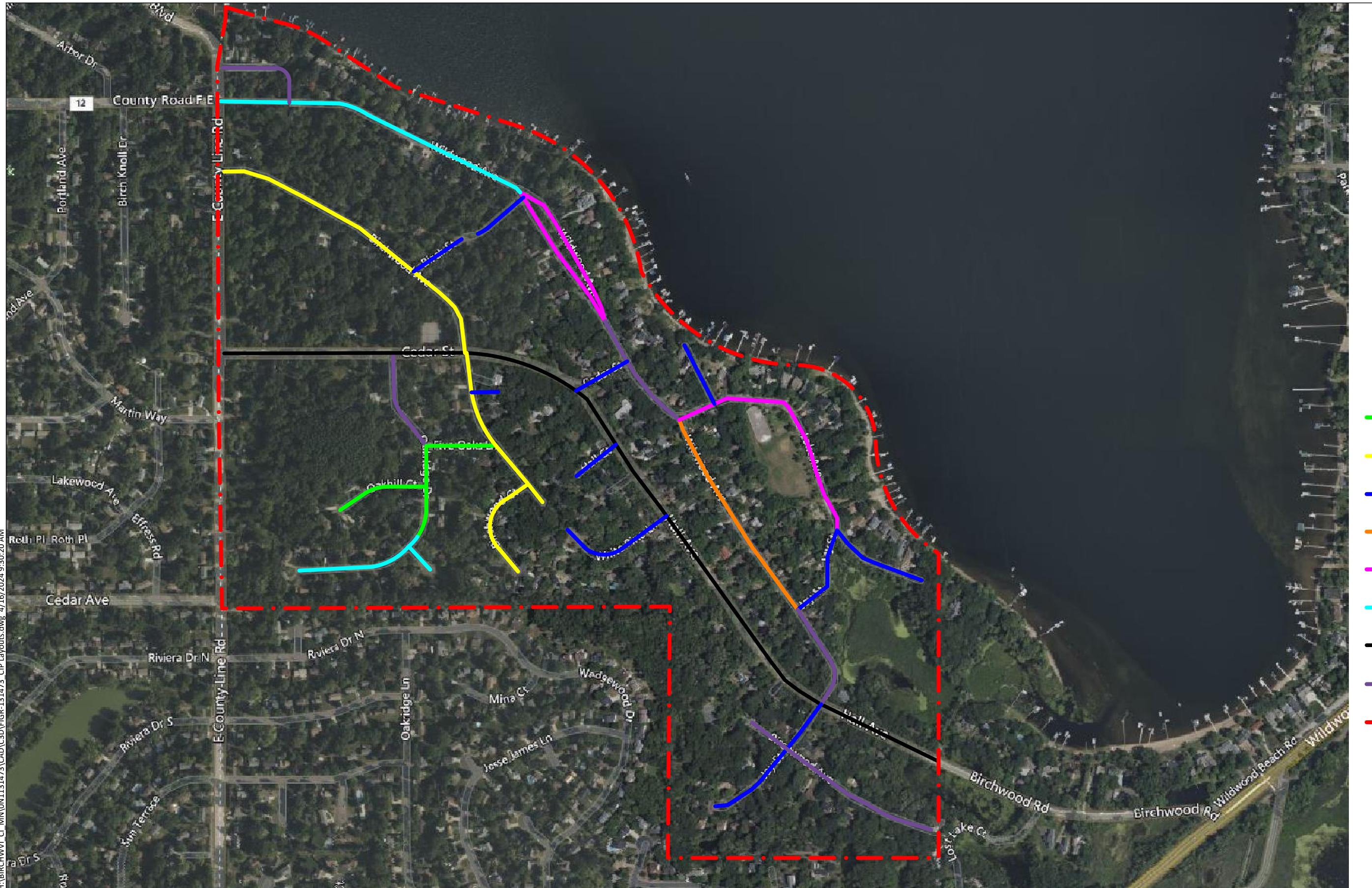
	EDOM	то	Reconstruction Year											
STREET SEGMENT	FROM	то	2037	2038	2039	2040	2041	2042	2043	2044	2045			
Birch St.	Birchwood Ave.	End of St.						CFSC						
Birchwood Ave.	East County Line Rd.	Cedar St./Hall Ave.				CFSC								
Birchwood Ave.	Cedar St./Hall Ave.	150' past Birchwood Ct.				CFSC								
Birchwood Ave.	End of St.	City Limits/End of St.				CFSC								
Birchwood Ct.	Birchwood Ave.	Center of cul-de-sac				CFSC								
Birchwood Lane	East County Line Rd.	Wildwood Ave.						CFSC						
Cedar St./Hall Ave.	East County Line Rd.	City Limits								RRR	RRR			
Cedar St.	Hall Ave.	Wildwood Ave.								RRR	RRR			
Five Oaks Lane	Oakridge Dr.	Birchwood Lane				CFSC								
Hall Ct.	Hall Ave.	Center of cul-de-sac						CFSC						
Iris St.	Wildwood Ave.	Lake Ave.						CFSC						
Jay St.	Hall Ave.	Center of cul-de-sac						CFSC						
Lake Ave.	Wildwood Ave.	Iris St.						CFSC						
Lake Ave.	Iris St.	End of St.						CFSC						
Lakewood Lane	Lake Ave.	End of St.						CFSC						
Oakridge Dr.	Cedar St./Hall Ave.	Oakview Ct.				CFSC								
Oakridge Dr.	Oakview Ct.	Center of cul-de-sac				CFSC								
Oakview Court	Oakridge Dr.	Center of cul-de-sac						CFSC						
Oakhill Court	Oakridge Dr.	Center of cul-de-sac				CFSC								
Owl St.	Wildwood Ave.	End of St.						CFSC						
Rice/Rosa Lane	Birchwood Ave.	End of St.						CFSC						
White Pine Lane	Hall Ave.	Center of cul-de-sac						CFSC						
Wildwood Ave.	East County Line Rd.	Owl St.					CFSC							
Wildwood Ave. (One Way South)	Owl St.	625' South of Owl St.					CFSC							
Wildwood Ave. (One Way North)	Owl St.	625' South of Owl St.					CFSC							
Wildwood Ave	Lake Ave.	Iris St.					CFSC							
Wildwood Ave.	625' South of Owl StLake Ave.	Iris StHall Ave.					CFSC							
Estin	nated Yearly Construction Cost		\$-	\$-	\$-	\$ 100,466	\$ 83,213	\$ 92,760	\$-	\$ 397,834	\$ 397,83			
	Annual Revenue		\$150,000	\$150,000	\$150,000	\$150,000	\$150,000	\$150,000	\$150,000	\$150,000	\$150,00			
	Cash Flow		\$456,601	\$606,601	\$756,601	\$806,135	\$872,922	\$930,162	\$1,080,162	\$832,328	\$584,49			

NOTE: Annual Revenue is anticipated to remain at \$100,000 until 2031 when it will increase to \$150,000. The Crack Fill and Seal Coat repair cycle will begin in 2031.

4	2045
_	
R	RRR
R	RRR
	\$ 397,834
,000	\$150,000
,328	\$584,494

## **Capital Improvement Plan**

Birchwood Village, MN







HORZ.	20 500 FET	
<u>L</u>	EGEND	
	2024	
	2025	
	2026	
	2027	
	2028-2029	
	2030	
	2031-2032	
	BEYOND 2032	
	CITY LIMITS	

**Repair Method** 

Group 1	
Group 2	
Group 3	
Group 4	

Reclaim, Reshape, Repave Mill + Overlay **Crack Fill and Seal Coat** 

## **Option 2**

	EDOM	STREET SEGMENT FROM TO			Reconstruction Year											
STREET SEGMENT	FROM	10	2024	2025	2026	2027	2028	2029	2030	2031	2032	2033	2034	2035	2036	
Birch St.	Birchwood Ave.	End of St.			CFSC									CFSC		
Birchwood Ave.	East County Line Rd.	Cedar St./Hall Ave.		M+O								CFSC				
Birchwood Ave.	Cedar St./Hall Ave.	150' past Birchwood Ct.		M+O								CFSC				
Birchwood Ave.	End of St.	City Limits/End of St.										CFSC				
Birchwood Ct.	Birchwood Ave.	Center of cul-de-sac		M+0								CFSC				
Birchwood Lane	East County Line Rd.	Wildwood Ave.												CFSC		
Cedar St./Hall Ave.	East County Line Rd.	City Limits								M+O	M+0				CFSC	
Cedar St.	Hall Ave.	Wildwood Ave.			CFSC										CFSC	
Five Oaks Lane	Oakridge Dr.	Birchwood Lane	RRR									CFSC				
Hall Ct.	Hall Ave.	Center of cul-de-sac			CFSC									CFSC		
Iris St.	Wildwood Ave.	Lake Ave.			CFSC									CFSC		
Jay St.	Hall Ave.	Center of cul-de-sac			CFSC									CFSC		
Lake Ave.	Wildwood Ave.	Iris St.						CFSC						CFSC		
Lake Ave.	Iris St.	End of St.			CFSC									CFSC		
Lakewood Lane	Lake Ave.	End of St.			CFSC									CFSC		
Oakridge Dr.	Cedar St./Hall Ave.	Oakview Ct.	RRR									CFSC				
Oakridge Dr.	Oakview Ct.	Center of cul-de-sac							M+O			CFSC				
Oakview Court	Oakridge Dr.	Center of cul-de-sac							CFSC					CFSC		
Oakhill Court	Oakridge Dr.	Center of cul-de-sac	M+O									CFSC				
Owl St.	Wildwood Ave.	End of St.			CFSC									CFSC		
Rice/Rosa Lane	Birchwood Ave.	End of St.			CFSC									CFSC		
White Pine Lane	Hall Ave.	Center of cul-de-sac			CFSC									CFSC	<u> </u>	
Wildwood Ave.	East County Line Rd.	Owl St.							M+O				CFSC			
Wildwood Ave. (One Way South)	Owl St.	625' South of Owl St.						RRR					CFSC			
Wildwood Ave. (One Way North)	Owl St.	625' South of Owl St.					RRR						CFSC			
Wildwood Ave	Lake Ave.	Iris St.				RRR							CFSC			
Wildwood Ave.	625' South of Owl StLake Ave.	Iris StHall Ave.											CFSC			
Estim	ated Yearly Construction Cost		\$ 117,658	\$ 102,151	\$ 67,614	\$ 168,667	\$ 76,389	\$ 96,322	\$ 97,120	\$ 99,820	\$ 99,820	\$ 100,466	\$ 83,213	\$ 92,760	\$ 91,400	
	Annual Revenue		\$100,000	\$100,000	\$100,000	\$100,000	\$100,000	\$100,000	\$100,000	\$150,000	\$150,000	\$150,000	\$150,000	\$150,000	\$150,000	
	Cash Flow		-\$17,658	-\$19,809	\$12,577	-\$56,090	-\$32,479	-\$28,801	-\$25,921	\$24,260	\$74,440	\$123,974	\$190,761	\$248,001	\$306,601	

NOTE: Annual Revenue is anticipated to remain at \$100,000 until 2031 when it will increase to \$150,000. The Crack Fill and Seal Coat repair cycle will begin in 2033 and occur every 7 years.

Repair Method

Group 1	
Group 2	
Group 3	
Group 4	

Reclaim, Reshape, Repave Mill + Overlay **Crack Fill and Seal Coat** 

## **Option 2**

STREET SEGMENT	FROM	то				Rec	onstructio	n Year			
			2037	2038	2039	2040	2041	2042	2043	2044	2045
Birch St.	Birchwood Ave.	End of St.						CFSC			
Birchwood Ave.	East County Line Rd.	Cedar St./Hall Ave.				CFSC					
Birchwood Ave.	Cedar St./Hall Ave.	150' past Birchwood Ct.				CFSC					
Birchwood Ave.	End of St.	City Limits/End of St.				CFSC					
Birchwood Ct.	Birchwood Ave.	Center of cul-de-sac				CFSC					
Birchwood Lane	East County Line Rd.	Wildwood Ave.						CFSC			
Cedar St./Hall Ave.	East County Line Rd.	City Limits								RRR	RRR
Cedar St.	Hall Ave.	Wildwood Ave.								RRR	RRR
Five Oaks Lane	Oakridge Dr.	Birchwood Lane				CFSC					
Hall Ct.	Hall Ave.	Center of cul-de-sac						CFSC			
Iris St.	Wildwood Ave.	Lake Ave.						CFSC			
Jay St.	Hall Ave.	Center of cul-de-sac						CFSC			
Lake Ave.	Wildwood Ave.	Iris St.						CFSC			
Lake Ave.	Iris St.	End of St.						CFSC			
Lakewood Lane	Lake Ave.	End of St.						CFSC			
Oakridge Dr.	Cedar St./Hall Ave.	Oakview Ct.				CFSC					
Oakridge Dr.	Oakview Ct.	Center of cul-de-sac				CFSC					
Oakview Court	Oakridge Dr.	Center of cul-de-sac						CFSC			
Oakhill Court	Oakridge Dr.	Center of cul-de-sac				CFSC					
Owl St.	Wildwood Ave.	End of St.						CFSC			
Rice/Rosa Lane	Birchwood Ave.	End of St.						CFSC			
White Pine Lane	Hall Ave.	Center of cul-de-sac						CFSC			
Wildwood Ave.	East County Line Rd.	Owl St.					CFSC				
Wildwood Ave. (One Way South)	Owl St.	625' South of Owl St.					CFSC				
Wildwood Ave. (One Way North)	Owl St.	625' South of Owl St.					CFSC				
Wildwood Ave	Lake Ave.	Iris St.					CFSC				
Wildwood Ave.	625' South of Owl StLake Ave.	Iris StHall Ave.					CFSC				
Estimated Yearly Construction Cost			\$-	\$-	\$-	\$ 100,466	\$ 83,213	\$ 92,760	\$-	\$ 397,834	\$ 397,83
Annual Revenue Cash Flow						\$150,000 \$806,135			\$150,000 \$1,080,162	. ,	

NOTE: Annual Revenue is anticipated to remain at \$100,000 until 2031 when it will increase to \$150,000. The Crack Fill and Seal Coat repair cycle will begin in 2033 and occur every 7 years.

	2045
	RRR
	RRR
	nnn
4	\$ 397,834
	\$150,000
	,